#### The Charter School East Dulwich



Aerial View



Site Elevation - South East - East Dulwich Grove Elevation Beyond Trees



Site Section - South West - East Dulwich Grove to Railway



Existing Massing





Dulwich Health Centre (Building A+B - General Teaching beyond)

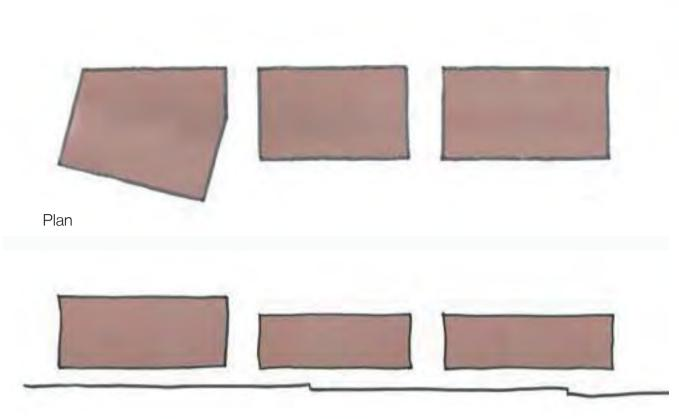


Impression from East Dulwich Grove with trees & Gatehouse faded

Jarvis Road Entrance

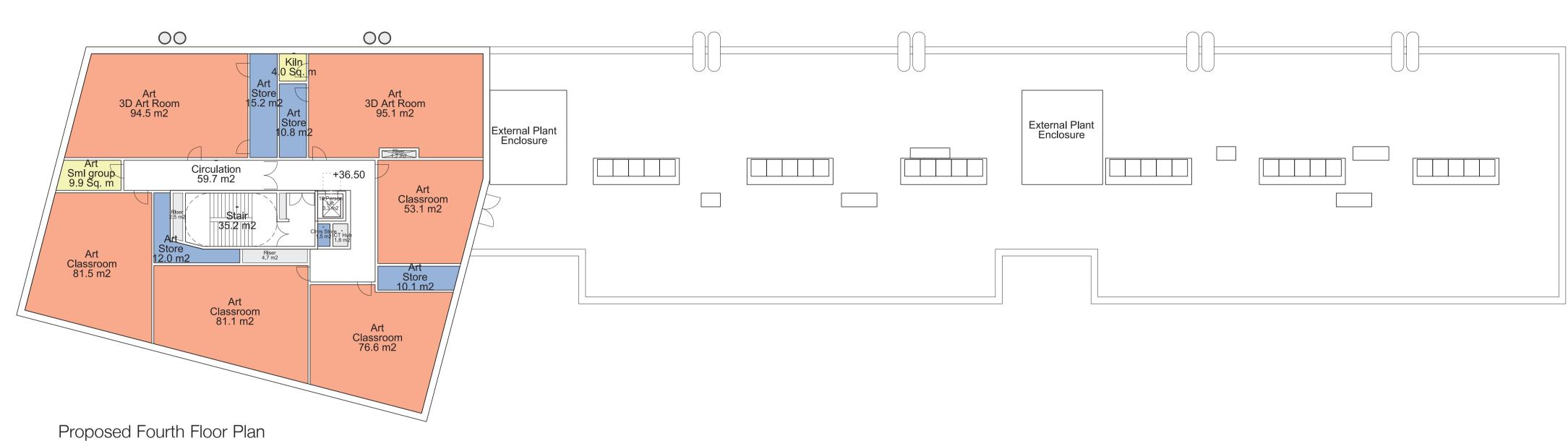


### The Charter School East Dulwich



Elevation

Concept Sketch - 3 Blocks

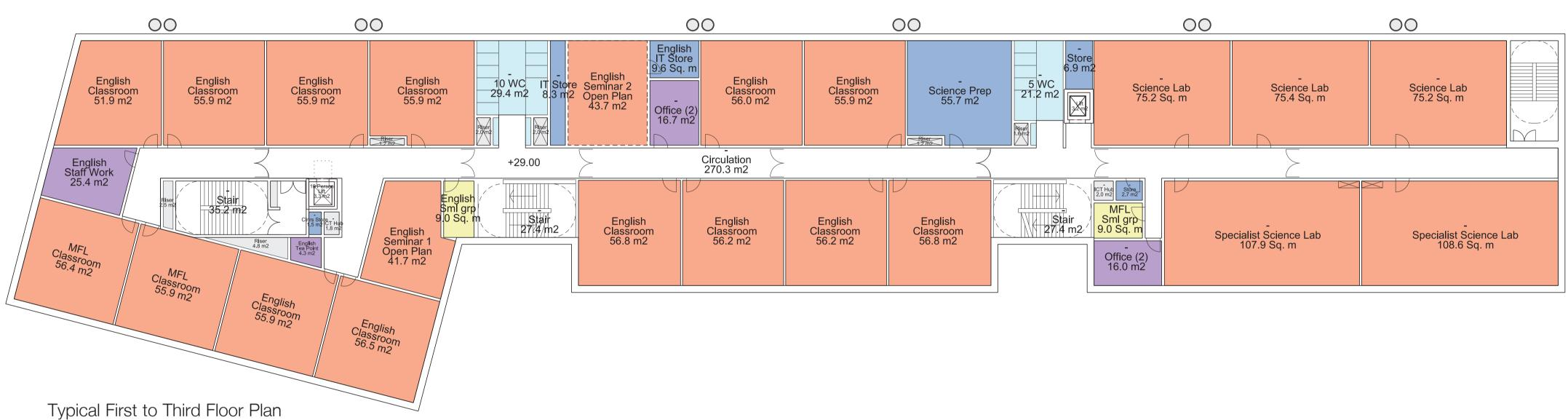




South west view in Parcel 1 towards Building A+B



View towards Building A+B entrance





Building A+B

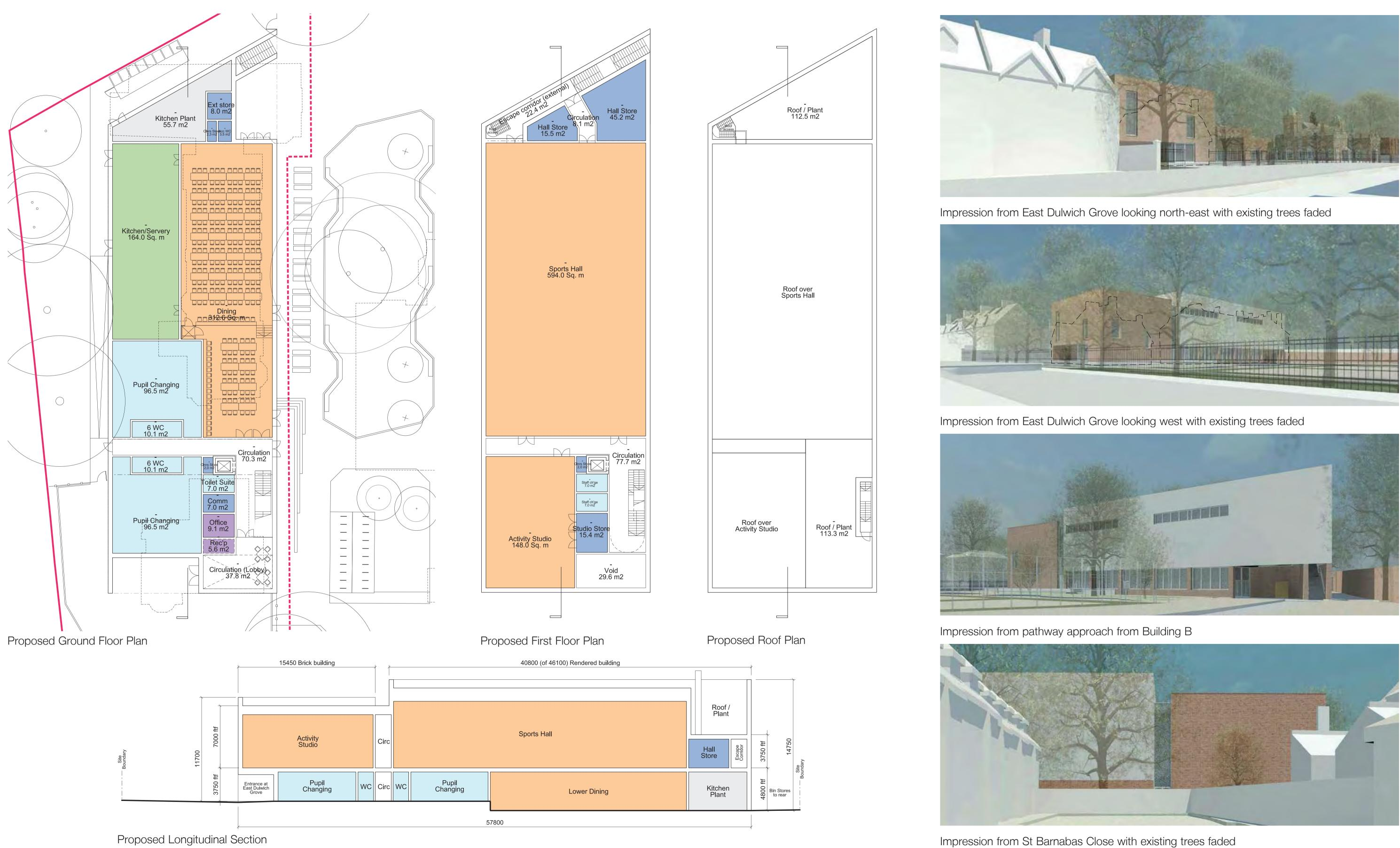




**The Charter School** East Dulwich



#### The Charter School East Dulwich

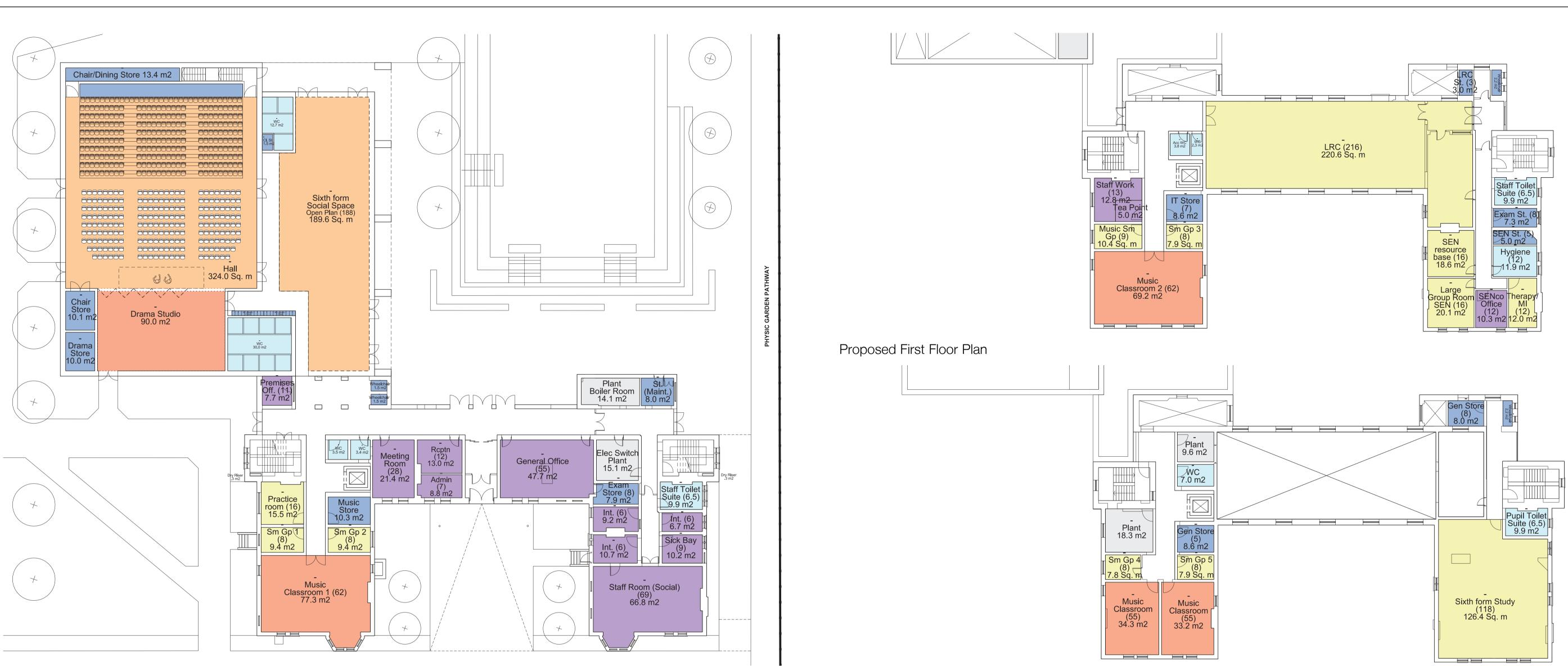


Building C





The Charter School East Dulwich



Proposed Ground Floor Plan



Proposed View from East Dulwich Grove

#### Proposed Second Floor Plan



Proposed View from Buildings A+B





**The Charter School** East Dulwich



#### The Charter School East Dulwich



Existing Site Materials


Materials











Н


Metals

Windows, Frames, Reveals















Brick

Referencing Existing Materials

ATA VALUE OF





**The Charter School** East Dulwich



Renders

Brick Detailing



#### The Charter School East Dulwich



Building A+B - General Teaching





Building C - Sports and Dining



Building D - Main Hall and Sixth Form



