Peckham Area Character Workshop

24 October 2023





@lb_southwark
 facebook.com/southwarkcouncil



What do we mean by area character?


National Design Guide

Planning practice guidance for beautiful, enduring and successful places









Peckham Area Character Study



Focus Area

Peckham and Rye Lane wards / AV.14 Peckham, Southwark Plan 2022









Existing Information

We have reviewed existing information on the area:

PHYSICAL

- Planning Context
- Topography & Views
- Geology
- History & Heritage
- Building types, Density & Height
- Open Space, Greenery & Ecology
- Access & Movement
- Air & Noise Pollution
- Flooding

Physical

HISTORY & HERITAGE

HISTORIC CHARACTER OVERVIEW

- Peckham Town Centre has a mixture of buildings of all ages. There are many Victorian shops on Peckham High Street and Rye Lane as well as some that date back to the 18th century. The middle of Rye Lane has a collection of inter-war buildings.
- There are also many newer buildings in the town centre built from the 1980s onwards. These are mostly set back from Peckham High Street and Rye Lane, with some notable exceptions including the Aylesham Centre.
- Immediately to the west of Rye Lane are many early and mid 19th century terraced and villa style housing developments. Most of these are Grade II listed or have been nominated for local listing.

- Peckham Hill Street contains a mixture of early and mid 19th century buildings and recently constructed developments.
- Late Victorian (Pre-War) terraces are grouped in the north-east and south-west of Peckham.
 More recent infill developments are also dispersed throughout these areas.
- There are post-war housing developments located in east and south-east Peckham.
 These are predominately flatted or maisonette low-rise developments. There are interspersed with industrial sites, transport infrastructure and newer flatter developments.
- North-west Peckham contains mostly low and mid-rise flats and terraced homes constructed in the 1990s or 2000s. There are also some post-war flat-based developments.

CONSERVATION AREAS



PECKHAM HILL STREE

The remnants of a 19th century planned suburban development with a strong landscape element.



HOLLY GROVI

An early to mid 19th century planned suburban development with a strong landscape element.



RYE LANE PECKHAN

Busy commercial streets characterised by a mixture of 18th to mid 20th century buildings.




NUNHEAD GREEN

19th to mid 20th century buildings focused on the central Green.

Physical

HISTORY & HERITAGE




Existing Information


We have reviewed existing information on the area:

PHYSICAL

- Planning Context
- Topography & Views
- Geology
- History & Heritage
- Building types, Density & Height
- Open Space, Greenery & Ecology
- Access & Movement
- Air & Noise Pollution
- Flooding







Existing Information

We have reviewed existing information on the area:

SOCIAL & ECONOMIC

- Demographics
- Social Equity
- Health & Wellbeing
- Social Development

Social + Economic

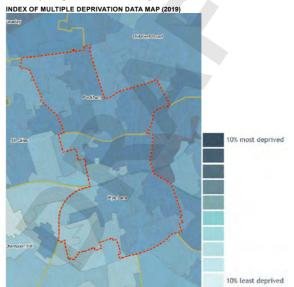
SOCIAL EQUITY

DEPRIVATION

The data maps on the following pages show the levels of deprivation across the Peckham area. The information is from The English Index of Multiple Deprivation¹. The darkness of blue shows the level of deprivation within an area.

The map for multiple deprivation (below) overlays the various indices of deprivation to give an overview. This suggests that Peckham has varying levels of deprivation. There are pockets of increased deprivation located around the Town Centre and the housing estates in the north, east and south of the study area. The areas of lower deprivation are concentrated in the south-west of the study area, including Copleston Road, Bellenden Road and Choumert Road.

Ministry of Housing, Communities & Local Government, 'English indices of deprivation 2019'



Data Source: The English Index of Multiple Deprivation 2019 (Ministry of Housing, Communities & Local Government, 2019)

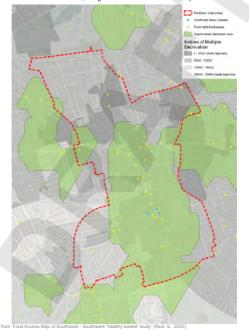
Social + Economic

HEALTH & WELLBEING

FOOD ACCESS MAP

A food access map was created looking at supermarket catchment areas and other food stores and street markets. Areas of multiple deprivation are also overlaid. This is to show how the food access is exacerbated by existing inequality and deprivation.

Central Peckham has a good level of food access, but there is a significant area with poor healthy food access in northern Peckham, which correlates with areas of deprivation. There is also a pocket of poor food access in the south-west of Peckham, though this area has lower levels of deprivation.




Existing Information

We have reviewed existing information on the area:

SOCIAL & ECONOMIC

- Demographics
- Social Equity
- Health & Wellbeing
- Social Development

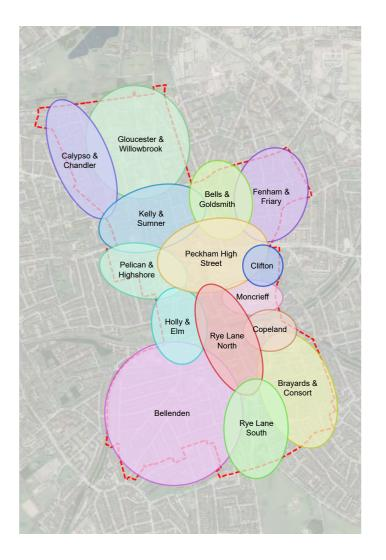


Existing Information

We have reviewed existing information on the area:

EXPERIENCE

- Local Identity
- Safety & Sociability
- Young People's Experience
- Covid-19 Impact
- Community Priorities & Goals



CHARACTER AREAS

The area overview analysis has been used to identify the following potential character areas in Peckham:

TOWN-CENTRE







3: Rye Lane South

RESIDENTIAL



5: Calypso & Chandler



7: Kelly & Sumner





11: Holly & Elm



13: Moncrieff





INDUSTRIAL/CREATIVE



4: Copeland



6: Gloucester & Willowbrook





10: Pelican & Highshore



12: Clifton



14: Bellenden

Introductory Exercise A great place is...


Workshop 1: Draft Character Areas in Peckham

Choose one of the draft character areas.

How would you describe this area?

What are key building, places and spaces in the area?

Where would you draw an outline of this area?



CHARACTER AREAS

The area overview analysis has been used to identify the following potential character areas in Peckham:

TOWN-CENTRE







3: Rye Lane South

RESIDENTIAL



5: Calypso & Chandler



7: Kelly & Sumner





11: Holly & Elm



13: Moncrieff





INDUSTRIAL/CREATIVE



4: Copeland



6: Gloucester & Willowbrook





10: Pelican & Highshore



12: Clifton



14: Bellenden

Workshop 2: Engaging on Character

What contributes to the unique character of the area? What has the most impact on area character?

Final Questions & Observations

Next Steps



Accessibility

My account

Services

Search Q

Home > Planning and building control > Design and conservation

Improvements to our website

We have made changes to our website to improve the way it looks and to give residents a better experience. You can find out more about this update here.

Area character studies

Peckham Area Character Study

We will be creating an up-to-date area character study in Peckham. This study will look at the buildings, spaces and places in Peckham. It will look at what makes the different areas in Peckham distinctive. It will look at what is working well in the design of the areas and what is not.

Initial Community Discussion – Tuesday 16 May

We held an initial conversation with members of the community in Peckham. This took place on Tuesday 16 May at the Peckham Levels and via Zoom. We presented the approach we have taken for past area character studies. We asked people their thoughts on the area character in Peckham. We responded to questions about the study and listened to recommendations. You can see the presentation and a summary of the discussion below:

In this article

Part 1

Area character studies

Part 2

Camberwell Area Character Study

Part 3

Peckham Area Character Study

Part 4

Previous Character and Heritage Studies

Workshop Summary on Southwark Website

- Workshop outputs & area descriptions.
- Discussion on area character.
- Questions & observations.

southwark.gov.uk/planningand-building-control/ design-and-conservation/ design-heritage-andcharacter?chapter=3



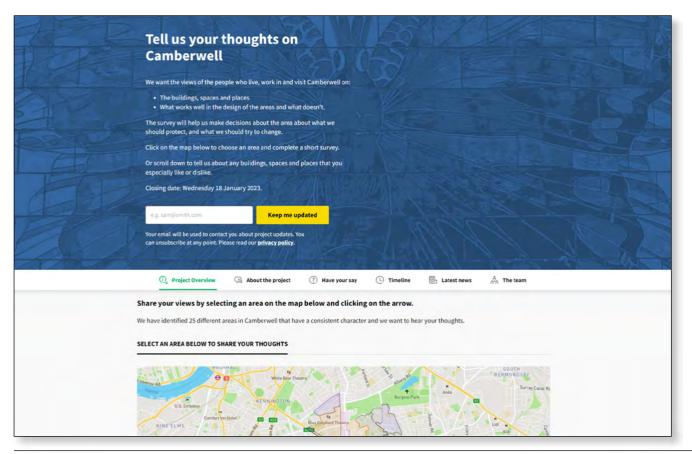




Consultation: November 2023 -February/March 2024

- Pop-up events.
- Attending local community groups, faith groups, and TRA meetings.
- Surveying.
- Interactive maps.

Example consultation website (Camberwell area character study):



Consultation: November 2023 February/March 2024 Website

- Allow people to respond online.
- Matches the in-person consultation (surveys and interactive maps).
- Allows everyone to see the anonymised responses.

Thank you for attending!

If you would like more information or have any further questions please email:

designconservation@southwark.gov.uk

or call: 07514 312049.